

# Saluda Shoals Park 5k

# Columbia, SC 29212

Gas
Pipeline

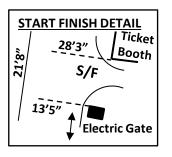
SCE&G

657763

## **USATF Certificate SC16008KWL**

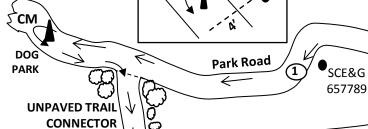
Effective Aug. 19, 2016 to Dec. 31, 2026 Measured Aug 17, 2016 by Ken Lowden RunOnSC@yahoo.com

### SALUDA SHOALS PARK EAST SPORTS COMPLEX



BRIDGE

Greenway Trail



Greenway Trail 0

#### **NOTES & RESTRICTIONS**

- 1. Not to Scale.
- 2. Not all cross streets or trails are illustrated.
- 3. Except where otherwise noted course has been measured on the shortest possible route using full width of the road to within 18" of curbs and other defined edges.
- 4. Runners are restricted to pavement on Greenway Trail and run S of sewer access covers in gravel parking lot as illustrated.
- 5. CM = Course monitor required to confirm runners follow course as measured.



#### **ELEVATION**

Start: 70 m Finish: 70 m Highest: 70 m Lowest: 55 m

S/F	21'8" E on Entrance road,28'3" S of Ticket Booth building & 13'5" N of gate electric box.
1/2	3'2" S of SCE&G 657793
1	15' SW of SCE&G 657789
TA	At dog park in center of road, 4' NW of SCE&G 657763 & 43'2" SE of Gas Pipeline Marker
2	65'10" SE of third Sewer Access Cover after entering paved Greenway Trail
3	121' S of Fire Hydrant

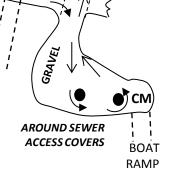
Park Road

SCE&G

657793

**Greenway Trail** 

SEWER ACCESS COVER O



Park Road

To St. Andrews Rd.

Park Entrance Rd.